Site visit Buerton 21 and 22 14 nove 2023

From the west, junction at Hankins Hey Lane, google image 2009



Below: image taken in 2021



Below: Area of open or "waste" land on left side





below: vicinity of termination point of Hankins Hey Lane shown on Tithe map






Above and below: vicinity of watercourse: closed field gates and 2 kissing gates




Continuation east of junction of FP19 Buerton below (images taken in 2021/2022)


































Western corner of farm buildings – no gate or posts obvious across the track Below field gate abandoned by outbuilding shown on track image below





Junction with FP21: FP21 contnues to the left and FP22 is to the right






Track carrying FP21
Below junction with FP23 – note field gate and "stile" on FP21





Farm access drive and FP21 (looking southwards). Indicative of part hedged



County/parish boundary. Field gate open. Track runs over brook which is culverted



Shropshire length of track
Junction with Audlem Road same date, 2009 as at Hankins Hey (no change 2023)



